

\\Sac1\Staff\PROJECTS\PCWA Hydro\PCWA Maps and Figures\MFP_map_17i11i_NaturalColor_07_PADversion.ai wurgler

Middle Fork Project Facts and Figures

PROJECT SUMMARY

Project Completed 1967 Total Energy Production Capacity: Average Annual Energy Production: Total Gross Water Storage: Earth and Rockfill Dams: Concrete Dams and Diversions: Tunnels and Penstocks:

223.75 megawatts 1,026,975 megawatt-hours 345,560 acre-feet 11,900,000 cubic yards 94,000 cubic yards 23.2 miles

		Storage
RESERVOIRS AND DIVERSIONS	Elevation	Capacity
Duncan Creek Diversion	5,265'	20 af
French Meadows Reservoir	5,262'	134,993 af
Hell Hole Reservoir	4,630'	207,590 af
North Fork Long Canyon Diversion	4,716'	0.39 af
South Fork Long Canyon Diversion	4,640'	0.83 af
Middle Fork Interbay	2,529'	175 af
Ralston Afterbay	1,175'	2,782 af
		Production
POWERHOUSES		
POWERHOUSES French Meadows Powerhouse	4.630'	Production Capacity 15.3 MW
	4,630' 4,240'	Capacity
French Meadows Powerhouse	,	Capacity 15.3 MW
French Meadows Powerhouse Hell Hole Powerhouse	4,240'	Capacity 15.3 MW 0.7 MW
French Meadows Powerhouse Hell Hole Powerhouse Middle Fork Powerhouse	4,240' 2,529'	Capacity 15.3 MW 0.7 MW 122.4 MW

TUNNELS

Duncan Creek-Middle Fork Tunnel French Meadows-Hell Hole Tunnel Hell Hole-Middle Fork Tunnel Middle Fork-Ralston Tunnel Ralston-Oxbow Tunnel Discharge Capacity 400 cfs 400 cfs 920 cfs

920 cfs 836 cfs 1,088 cfs

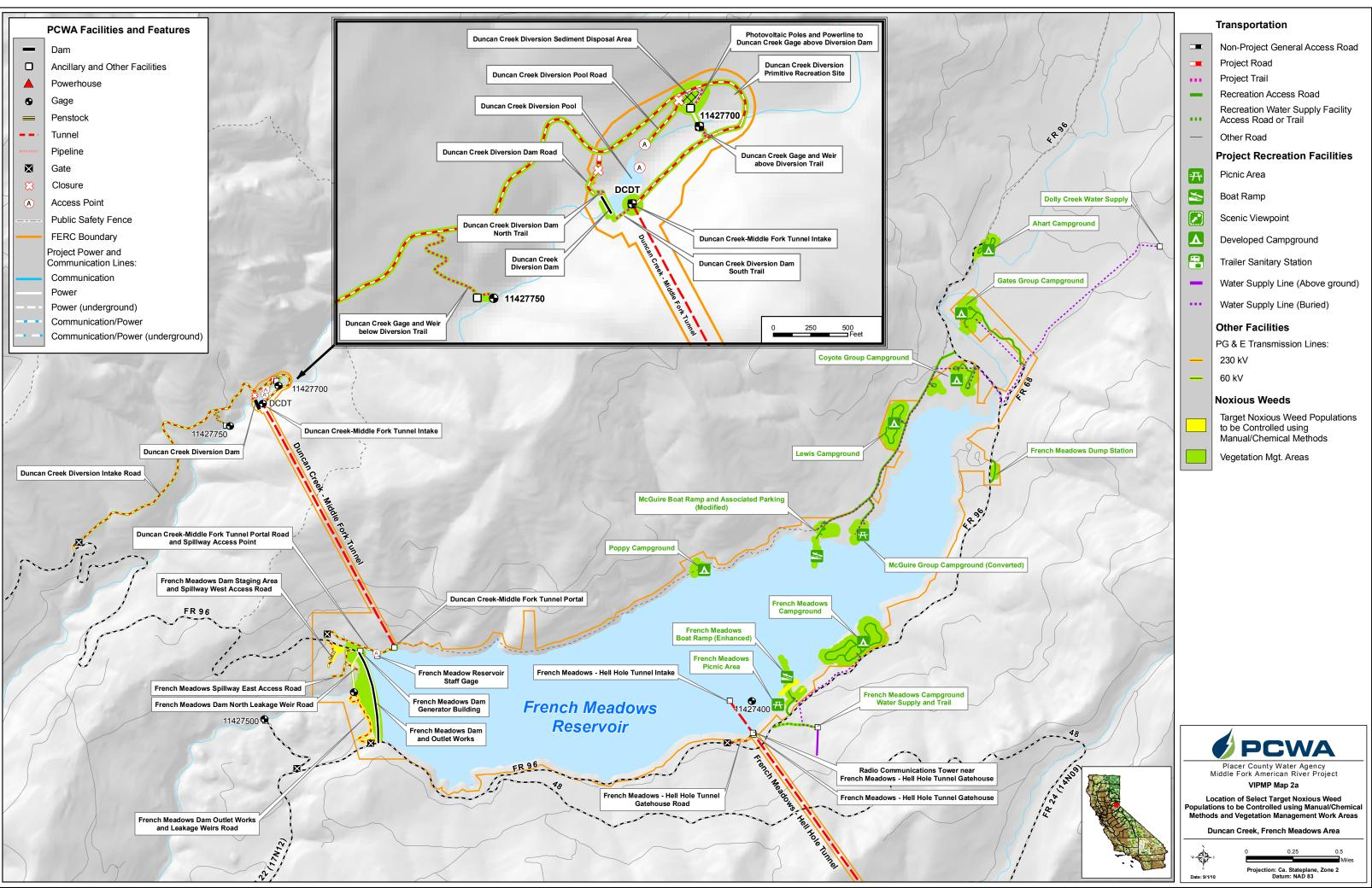




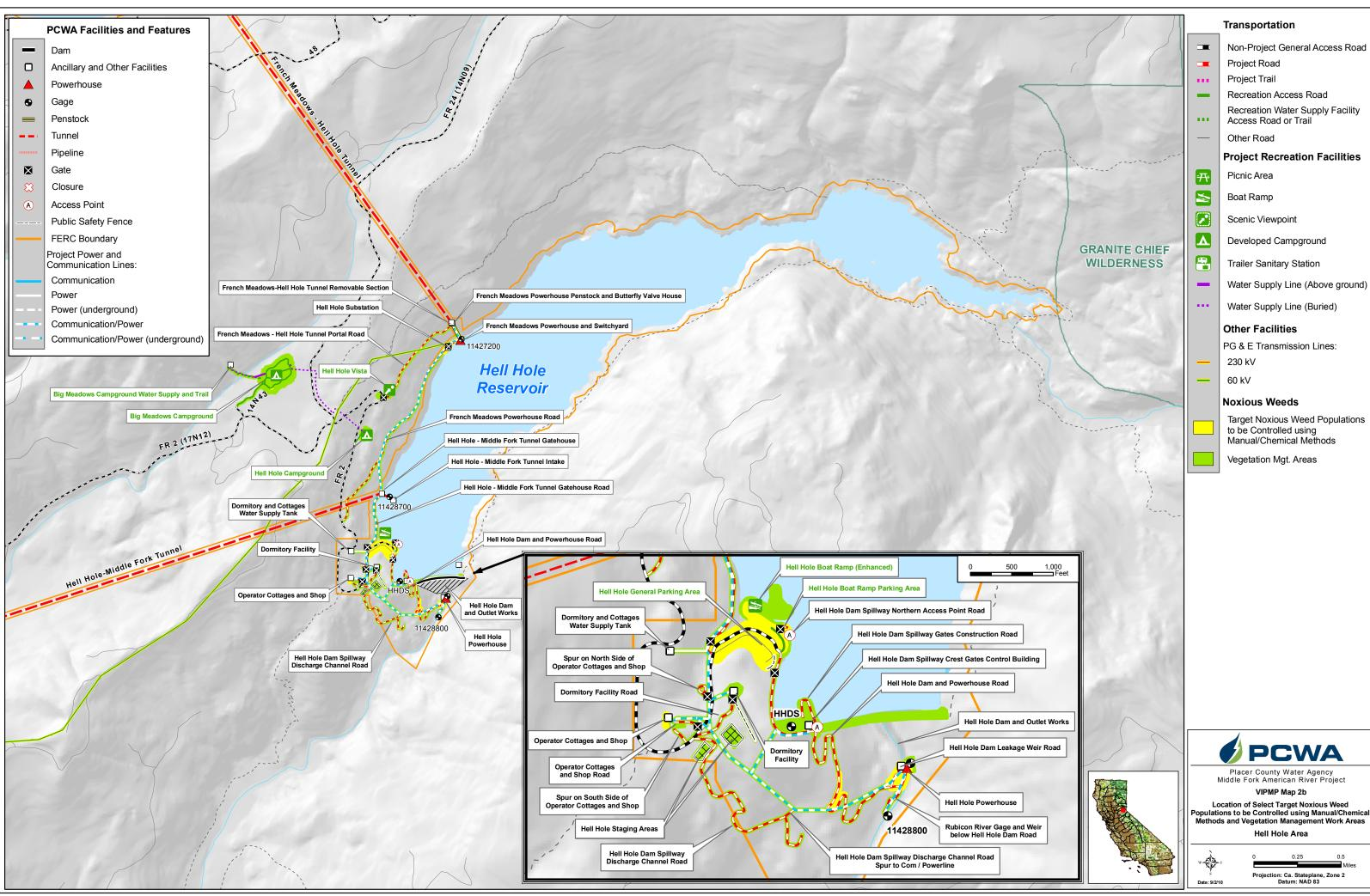
Placer County Water Agency Middle Fork American River Project

VIPMP Map 1 Middle Fork Project and Vicinity

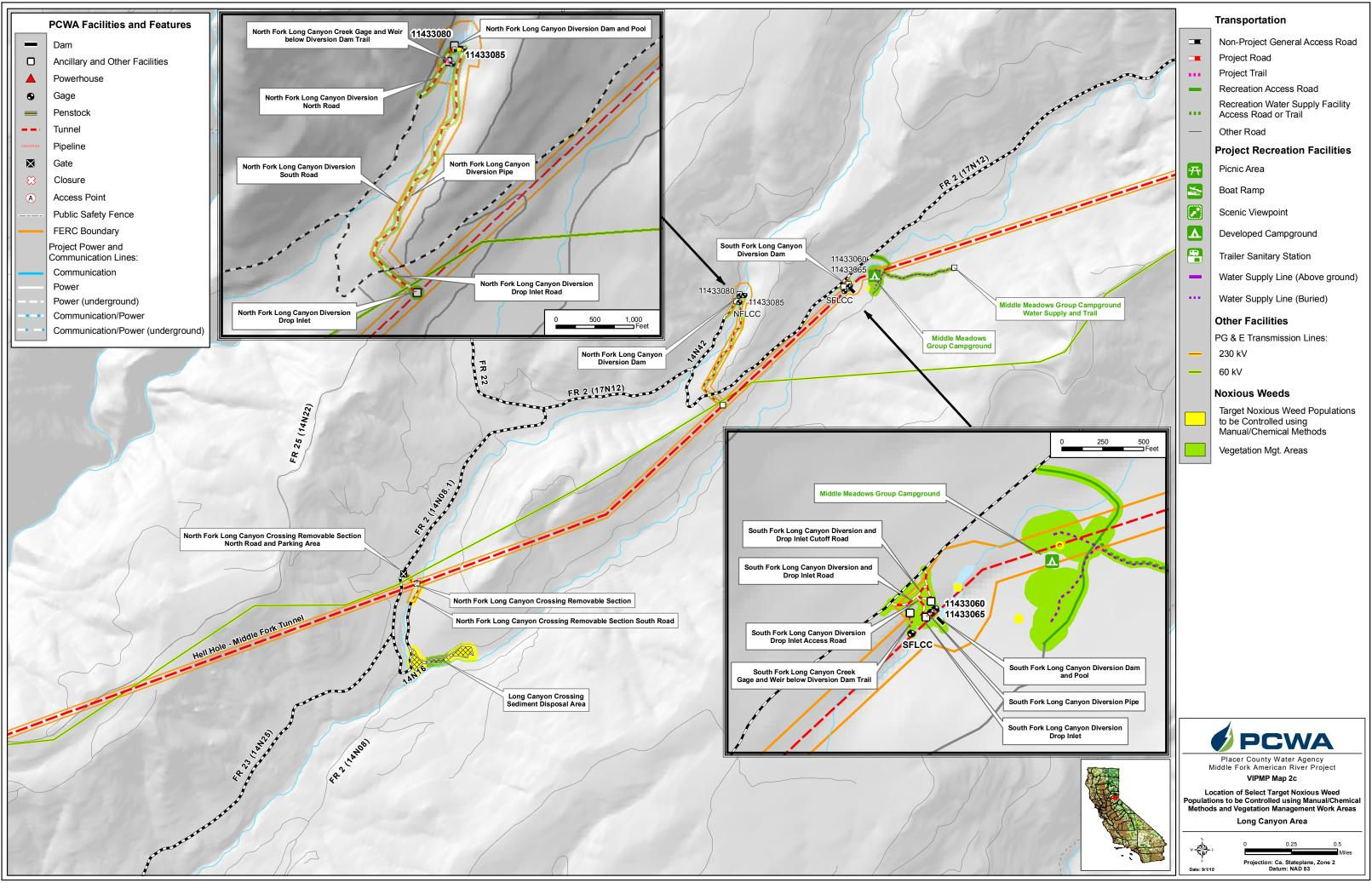
Date: 8/27/07



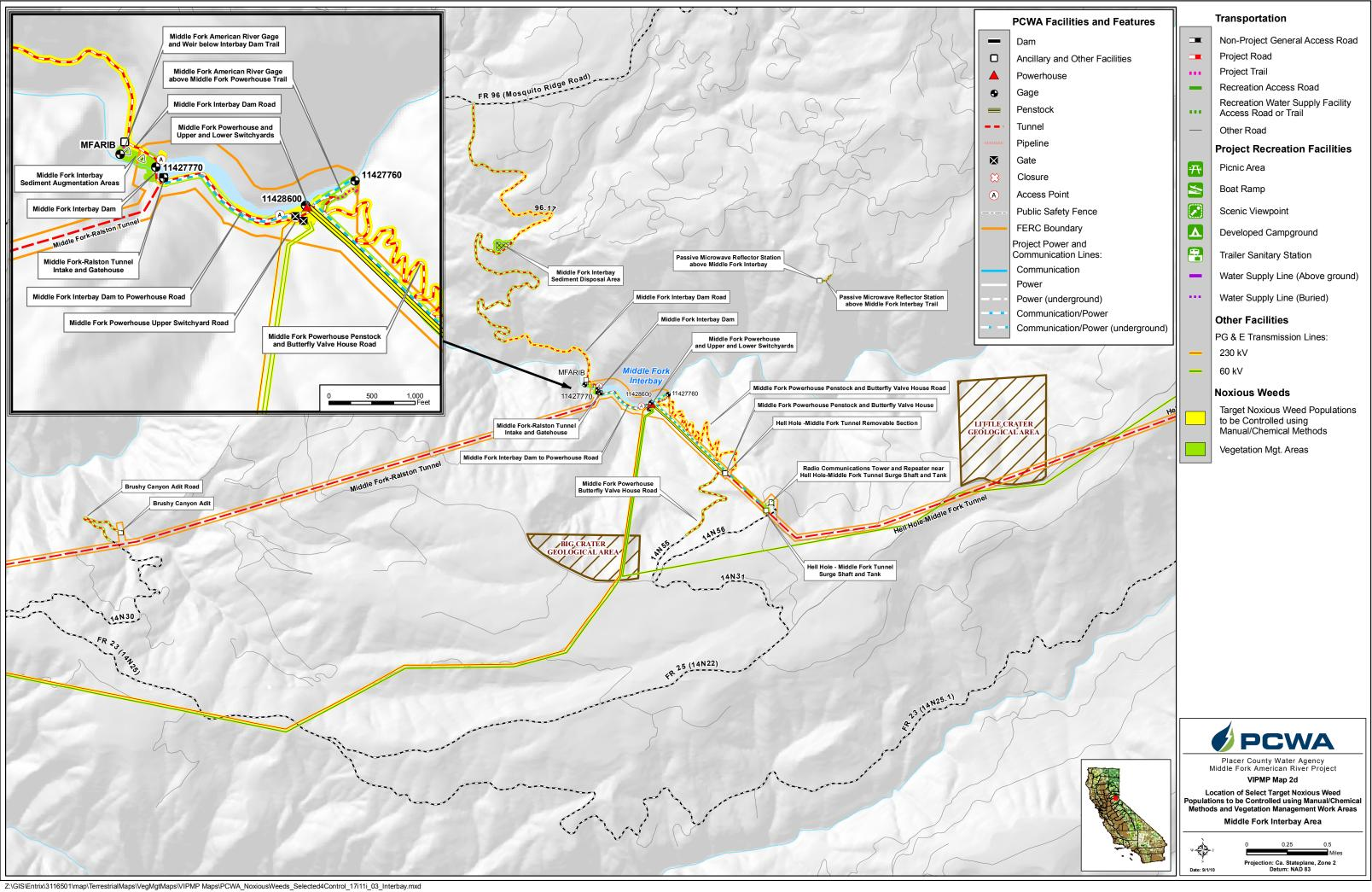
Z:\GIS\Entrix\3116501\map\TerrestrialMaps\VegMgtMaps\VIPMP Maps\PCWA_NoxiousWeeds_Selected4Control_17i11i_03_FrenchMeadows.mxd

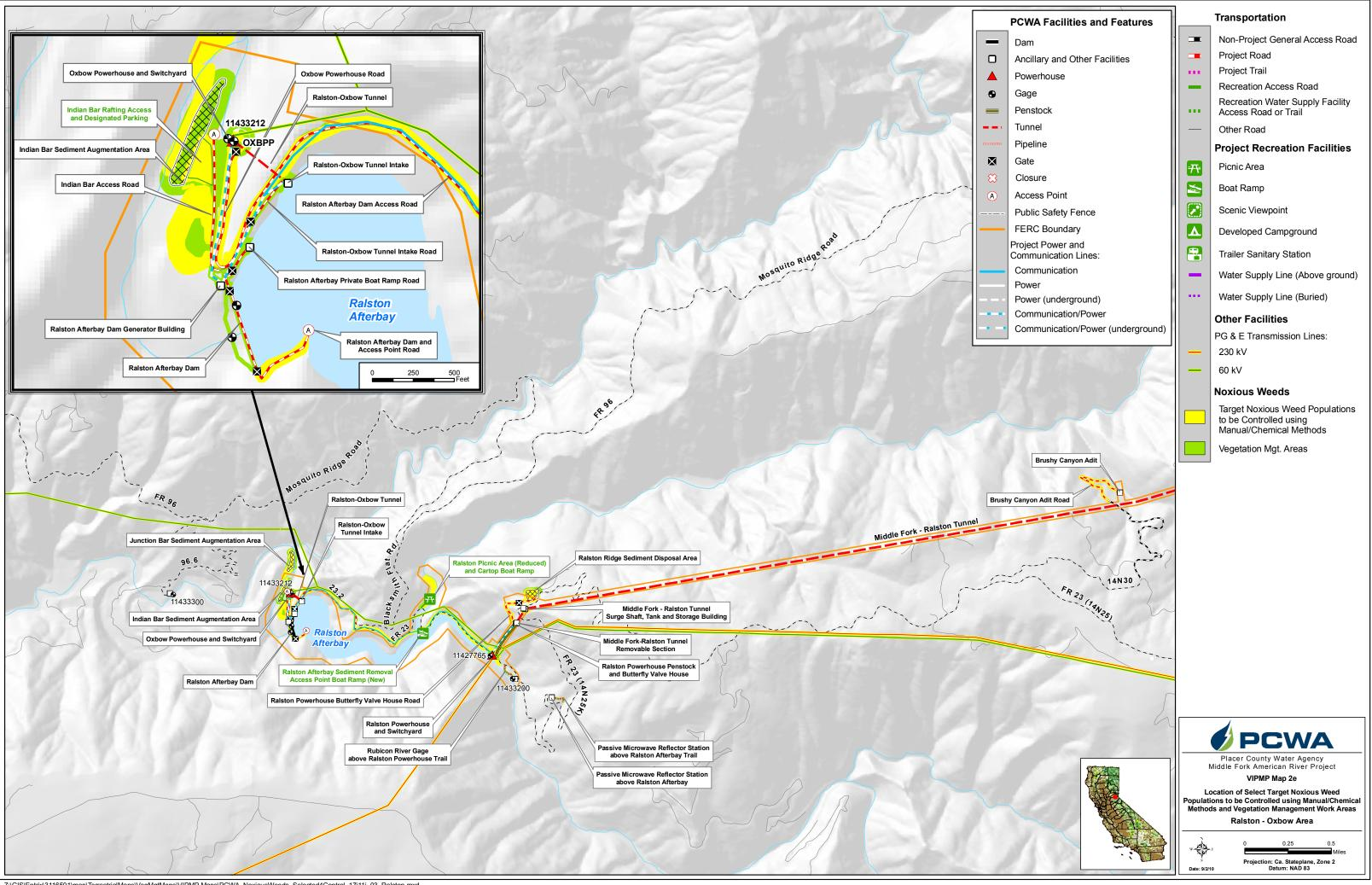


Z:\GIS\Entrix\3116501\map\TerrestrialMaps\VegMgtMaps\VIPMP Maps\PCWA_NoxiousWeeds_Selected4Control_17i11i_03_HellHole.mxd



Z:\GIS\Entrix\3116501\map\TerrestrialMaps\VegMgtMaps\VIPMP Maps\PCWA_NoxiousWeeds_Selected4Control_17i11i_03_LongCanyon.mxd





Z:\GIS\Entrix\3116501\map\TerrestrialMaps\VegMgtMaps\VIPMP Maps\PCWA_NoxiousWeeds_Selected4Control_17i11i_03_Ralston.mxd